Lake Tahoe Angora Fire Workshop


Joe R. McBride
University of California
Berkeley, CA

Objectives

- 1. Discuss the effects of urbanization on Forest Structure, Species Composition, and Undeveloped Forest Fragments
- 2. Identify the factors contributing to the changes in the Lake Tahoe urban forest
- 3. Predict future characteristics of the Lake Tahoe Urban Forest with particular reference to the Angora Fire Area



Previous Research





Human History of the Tahoe Basin


- Native American Period
- Euro-American Period


Pre-1950

Post 1950


























Population Growth

| | Year Round | d Summer |
|------|-------------------|-------------------|
| Year | <u>Population</u> | Population |
| 1950 | 2,500 | 5,000 |
| 1960 | 10,000 | 20,000 |
| 1980 | 50,000 | 90,000 |
| 2000 | 67,000 | >100,000 |

Characteristics of the Lake Tahoe Urban Forest

- 1. "Pre-settlement" natural forest context for urbanization
- 2. Structure of the Urban Forest
- 3. Tree Species Composition of the Urban Forest
- 4. Fragmentation of the Urban Forest


Mixed Conifer

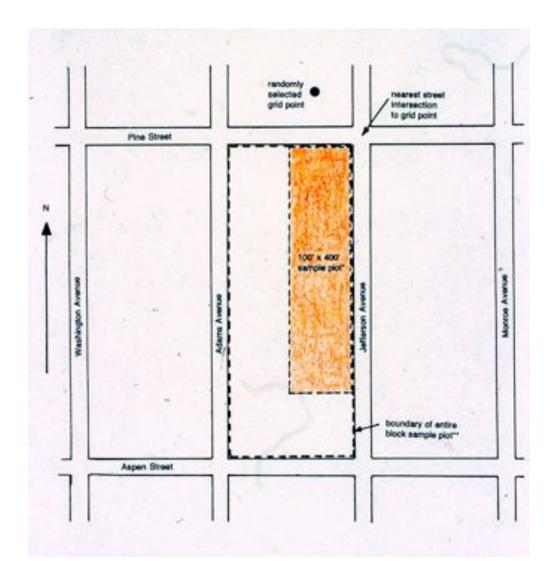


Jeffrey Pine



Lodgepole Pine









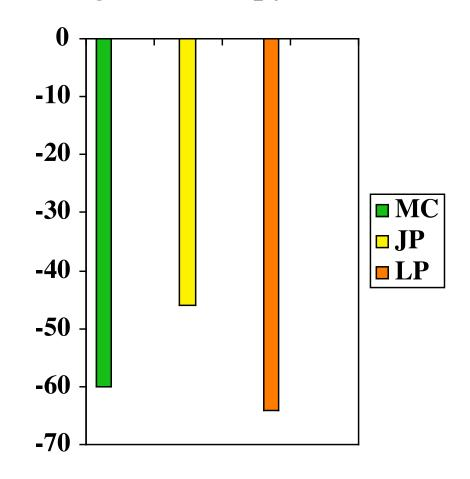
Forest Structure

- 1. Canopy cover
- 2. Tree Density
- 3. Species Richness
- 4. Size Class

Tree Canopy Cover

| Forest Type | <u>Undeveloped</u> | <u>Developed</u> |
|----------------|--------------------|------------------|
| Mixed Conifer | 77 | 31 |
| Jeffrey Pine | 67 | 33 |
| Lodgepole Pine | 76 | 27 |

Change in Canopy Cover (%)







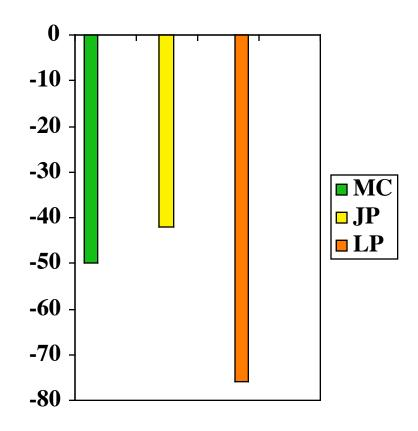
Density (#/ac) of Native Conifer Trees

| Forest Type | Undeveloped | Developed | % Difference |
|----------------|-------------|-----------|--------------|
| Mixed Conifer | 277 | 153 | - 50.3 |
| Jeffrey Pine | 142 | 83 | - 41.6 |
| Lodgepole Pine | 361 | 88 | - 75.7 |

Tree Density (#/ac)

| Forest Type | <u>Undeveloped</u> | <u>Developed</u> |
|----------------|--------------------|------------------|
| Mixed Conifer | 277 | 153 |
| Jeffrey Pine | 142 | 83 |
| Lodgepole Pine | 361 | 88 |

Change in Tree Density (#/ac)



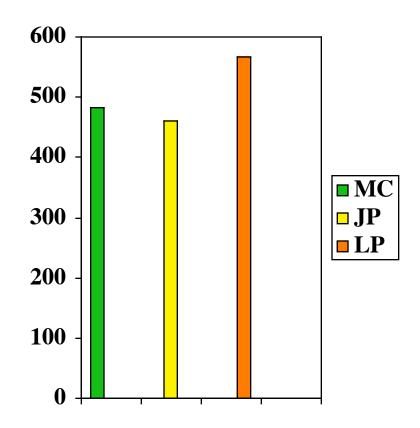





Tree Species Richness (# species in sample)

| Forest Type | <u>Undeveloped</u> | <u>Developed</u> |
|----------------|--------------------|------------------|
| Mixed Conifer | 6 | 29 |
| Jeffrey Pine | 5 | 23 |
| Lodgepole Pine | 3 | 17 |

Change in Tree Species Richness (%)

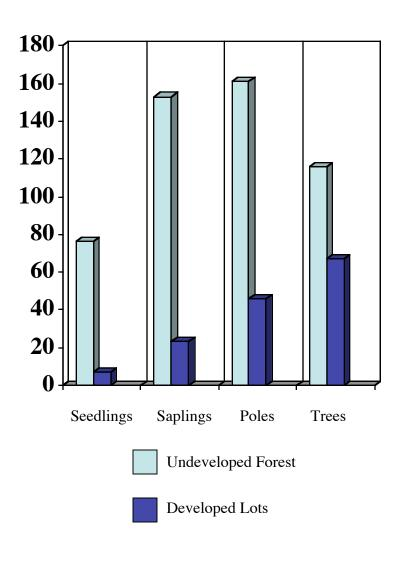




Size Class Distribution of Native Conifers

| | Number per Acre | | | | |
|----------------|-----------------|-----------|-----|-------|-------|
| Forest Type | Lot Type | Seedlings | | Poles | Trees |
| Mixed Conifer | Undeveloped | 1 76 | 153 | 161 | 116 |
| | Developed | .7 | 23 | 46 | 67 |
| Jeffrey Pine | Undeveloped | d 2 | 3 | 1 4 | 138 |
| | Developed | 0 | 2 | 3 | 80 |
| Lodgepole Pine | Undeveloped | d 2 | 15 | 53 | 308 |
| | Developed | 0 | 2 | 5 | 83 |

Size Class Distribution of Native Conifers in the Mixed Conifer Forest Type (#/ac)





Species Composition

- Tree Species
- Native vs. Exotic Species
- Conifer vs. Hardwood Species

Forest Type Number of Tree Species

Mixed conifer 29

Jeffrey pine 23

Lodgepole pine 17

Total 35

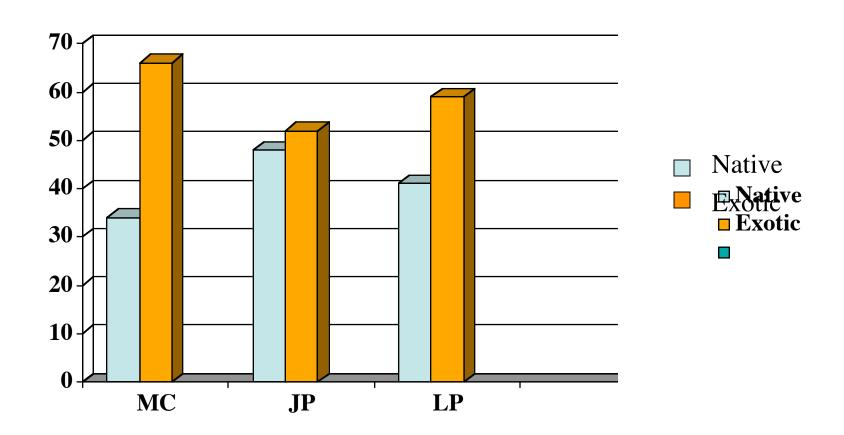
Tree Species observed on developed lots at South Lake Tahoe and Tahoe City

| Species | | City | | South Lak | THE RESERVE AND ADDRESS OF THE PERSON NAMED IN |
|---|-------|-------|-----|--------------|--|
| | med (| omier | | Jeffrey Pine | Lodgepole |
| Ables concolor (white fir) | | 5.4. | | | |
| Abies magnifica (red fir) | - 0 | | +:- | Q 10 | |
| Acer dasycarpum (silver maple) | | | | | • |
| Acer ginnala (Amur maple) | | | | | |
| Acer glabrum (mountain maple) | 1 | | | 1 | |
| Acer palmatum (Japanese maple) | 9 | | | | |
| Acer platanoides (Norway maple) | | | | • | |
| Acer saccharum (sugar maple) | | • | | | • |
| Alnus rhombifolia (white alder) | | • | | • | |
| Betula pendula (European white birch) | | | | • | • |
| Calocedrus decurrens (incense cedar) | | • | | • | • |
| Cercis canadensis (American redbud) | 0 | • | | | |
| Crategus spp. (Crabapple) | 3 | | | • | |
| Juniperus californica (California juniper | r) | 473 | | • | |
| Koelreuteria paniculata (goldenrain tree |) . | | | | |
| Malus pumila (apple) | | | 7 | • | |
| Pinus thunbergii (Japanese black pine) | | | | | |
| Picea pungens (Colorado blue spruce) | | • | | | |
| Pinus contorta (lodgepole pine) | | • | | | |
| Pinus jeffreyi (Jeffrey pine) | | • | | | |
| Pinus lambertiana (Sugar pine) | | • | | | |
| Pinus mugo (mugho pine) | | • | | | |
| Populus nigra "Italica" (Lombardy poplar | () | | | | |
| Populus tremuloides (Aspen) | | | | | |
| Populus trichocarpa (western black cottonwo | ood) | | | | |
| Prunus cerasifera (purpleleaf plum) | | | | | |
| Prunus serrula (Japanese flowering che | rry) | | | 555 | 1.75 |
| Quercus alba (white oak) | | | | | |
| Quercus palustris (pin oak) | | | | 12 | |
| Robinia pseudoacacia (black locust) | | | | - 2 | 3.5 |
| Salix babylonica (weeping willow) | | | | | |
| Salix matsudana (Hankow willow) | - 36 | | | | |
| Salix scouleriana (Scouler's willow) | | | | - 12 | - 5 |
| Sequioadendron gigantea (giant sequoia | | 200 | | | |
| Sorbus aucuparia (mountain ash) | | | | | |
| obrasa sacablans (monneam sen) | | | | | • |

Native vs. Exotic Species Composition


| | | Mixed C | onifer | Jeffrey | Pine | Lodgepol | e Pine |
|------|----------------------------|----------------|----------------|-------------|-----------|-------------|-----------|
| Spec | ies Origin ve to Forest | Undeveloped | Developed | Undeveloped | Developed | Undeveloped | Developed |
| | Conifer | 4 | 4 | 3 | 3 | 2 | 2 |
| | Hardwood | 2 . | 2 | 2 | 2 | 1 | 1 |
| | Total | 6 | 6 | 5 | 5 | 3 | 3 |
| | Percent | 100 | 20.7 | 100 | 21.7 | 100 | 17.7 |
| Nati | ve to Tahoe | Basin, but not | native to Fore | est Type: | | | |
| | Conifer | 0 | 2 | 0 | 4 | 0 | 2 |
| | Hardwood | 0 | 2 | 0 | 2 | 0 | 2 |
| | Total | . 0 | 4 | 0 | 6 | 0 | 4 |
| | Percent | 0 . | 13.7 | 0 | 26.1 | 0 | 23.5 |
| Exot | tic: | | | | | | |
| | Conifer | 0 | 4 | 0 | 2 | 0 | 2 |
| | Hardwood | 1 0 | 15 | 0 | 10 | 0 | 8 |
| | Total | 0 | 19 | 0 | 12 | 0 | 10 |
| 1 | Percent | . 0 | 65.6 | . 0 | 52.2 | 0 | 58.8 |

Native vs. Exotic Tree Species on Developed Lots (%)



Conifer vs. Hardwood Species

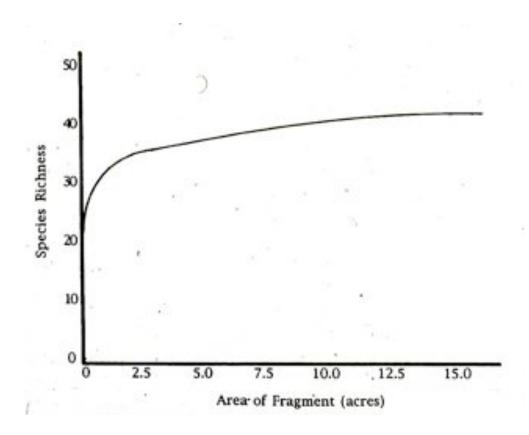
| | Mixed | Conifer | Jeffre | y Pine. | Lodgep | ole Pine | Avera | ge |
|-----------|-------|---------|--------|---------|--------|----------|-------|------|
| Tree Type | Und. | Dev. | Und. | Dev. | Und. | Dev. | Und. | Dev. |
| Conifer | 66.7 | 34.5 | 60.0 | 39.1 | 66.7 | 35.3 | 64.5 | 36.3 |
| Hardwood | 33.3 | 65.5 | 40.0 | 60.9 | 33.3 | 64.7 | 35.5 | 63.7 |



Characteristics of Forest Fragments

| Characteristic | Range |
|------------------------------|----------------------|
| Size | 2000 to 871,200 ft.2 |
| Perimeter | 190 to 4493 ft. |
| Canopy Cover | 5 to 100 % |
| Litter Depth | 0.25 to 4.2 in. |
| Distance from Forest Edge | 0 to 4909 ft. |

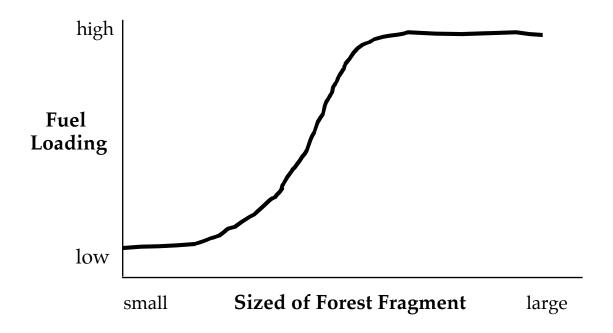
Species Richness of Forest Fragments



Correlation between Species Richness and Characteristics of Forest Fragments

| Species Richness | <u>Area</u> | Perimeter | Canopy Cover | Litter Depth | Distance to Forest Edge |
|------------------|-------------|-----------|-----------------|-----------------|----------------------------|
| Total Species | + | 0 | - | 0 | 0 |
| Native Species | + | 0 | - | 0 | 0 |
| Exotic Species | + | + | 2 | 2 | + |

Fuel Loading in relation to Fragment Size



Small Forest Fragment



Large Forest Fragment



Factors contributing to changes in the forest



MOUNTAIN NEWS BRIEFS

Staples arrives, trees and shortcut go

By Catherine Abel

Locals who live or work near the Y have long used a very short street for access between Highway 50 and James Street. That option is gone. The unnamed street is gone, subsumed igto what will be the parking lot of the new Staples office supply store.

David Gay, operator for many years of the James Street propune facility, said he leased the property from CalTrans and built the street long ago for the convenience of his truck drivers. "Dave Goy Lane" was quickly adopted by other locals. "I've used it myself for 27 years," said David Kurtzman, owner of Aspen

Real estate law recognizes what is called "right of adverse possession," in which a road or footpath can become public property if it has been used "openly and notoriously," for at least five years.

The catch, says Dale Sare, a local attorney, is that such use must be "adverse" to the self-interest of the property owner.

But road-builder Gay made no attempt to prevent the public from using the road he



A tractor hauls away a 42-inch diameter Jeffry pine cut down to make way for a new Staples discount office supply store near the "Y".

"If this was a permissive use, the owner Mikasa property." Sare, a local attorney.

could withdraw that permission," said Dale Another concern voiced by Y-area locals has been the loss of several large trees on Since Staples' site plan provides for the property. About six trees with diameters built. And anyway, Kurtzman said, such access to James Street as well as to up to 42 inches have been felled. "TRPA "adverse possession" rules don't apply to Highway 50, Sare predicts that locals will approved it," said Kathy Wilson of the land owned by the state.-CalTrans, in this incorporate its parking lot into their short-city's planning department. The rule cut strategy, "like they do across the against cutting live trees of more than 30

inches in diameter doesn't apply, she said, "if they're within the footprint of the building.

Eight trees of 14 to 24 inches have been taken down, with TRPA permission, from what will be the parking lot. Two remain. Other much smaller trees have been left around the perimeter of the lot as landscaping.

The store building, on the south end of the two-acre lot, will be approximately 140 by 160 feet. The parking lot is to have 74 spaces, four of them for the handicapped.

"They have their demolition and grading permits," Wilson said. "We expect the building permit (soon)."

Kurtzman said he agrees with locals who say there is not enough business to support two Y-area office supply stores. "It's a good thing, though," he said. "Both locations will be improved from what they were, and whichever one fails will probably be converted to another outlet

"I'm amazed that both are going forward," Sare said.

A rumor circulating around town that Office Depot will sell its underconstruction building next to McDonald's on Hwy. 89 to Meeks Lumber is untrue, said Teri Jamin, city Public Services Director. "That lot is not big enough for a lumber yard," she said.











- Lawn Maintenance
 Aerating & Thatching
 Landscape Construction
- & Design
 Sprinkler Installation

Now Accepting NEW Maintenance Accounts for COMMERCIAL Y HOMEOWNERS ASSOC, Y RESIDENTIAL

Serving Lake Tahoe Since 1979

CA License #669121

NV License #43675

44-TURF 5 4 4 - 8 8 7 3

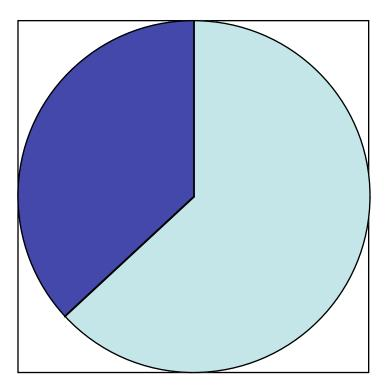


Trees offered for sale in Tahoe City and South Lake Tahoe

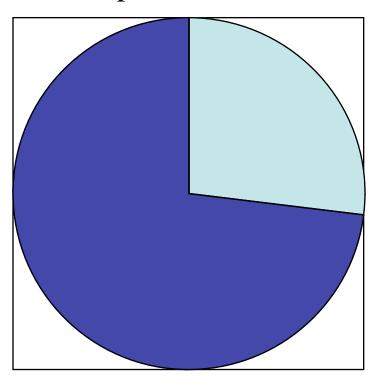
| Species (and cultivars) | Number | Percent of Total | |
|-------------------------|--------|------------------|--|
| Total Number | 110 | 100 | |
| Total Hardwoods | 80 | 72.7 | |
| Native Hardwo | oods 3 | 2.7 | |
| Total Conifers | 30 | 27.3 | |
| Native Conifers | s 5 | 4.5 | |

Tree Species Composition

Natural Forest



Developed Lots





Landscape Design Characteristics of Nursery Trees

| Characteristic | <u>Number</u> | Percent of Total |
|-----------------------|---------------|------------------|
| Fall Color | 40 | 36.4 |
| Evergreen | 31 | 28.2 |
| Showy Flowers | 28 | 25.4 |
| Edible Fruit | 10 | 9.1 |
| Fire Hazard | 70 | 63.6 |

Future Characteristics of the Lake Tahoe Urban Forest

Unburned Areas

Alternative Scenarios for Burned Area



Future Characteristics of the Unburned Lake Tahoe Urban Forest

```
a. Species Composition
```

Confer ----> hardwood

b. Canopy Cover


Tree Density


d. Fire hazard

Alternative Scenarios for Burned Area

- 1. Unassisted Recovery of Vegetation
- 2. Restoration of Pre-fire Urban Forest
- 3. Vegetation Management to reduce Fire Hazard

Jacksonville, FL





The Red Shirt, Winslow Homer





Great Jacksonville Fire, 1901











Jacksonville, Fl - 2005












Future Considerations for the Tahoe Urban Forest

What do people want?
How can these desires relate to the ecology of the Tahoe Basin?

MOUNTAIN NEWS STREETALK

What does Tahoe need?







"More stores. Maybe a Walmart or Mervyn's. Those types of stores."

-Judy Romero South Lake Tahoe



"A lot more happiness, harmony and mutual respect among drivers."

-Annamarie E. Wyatt South Lake Tahoe



"More places for minors to hang out. A place to go where we don't get yelled at."

-Katie Salberg South Lake Takee



"More free recreational opportunities for kids — scoot fields, moquethell, miler skating, that kind of thing. There's no place for kids."

-Terri Senteio South Lake Tahoe

MOUNTAIN NEWS LETTERS & VIEWS

How can these desires relate to the ecology of the Tahoe Basin?

Fire hazard and plants
Water requirements of plants
Nutritional requirements of plants
Fire behavior

End





Species Composition of Natural Forest and Nursery Trees

| Tree Type | Natural Forest (%) | Nursery (%) |
|-----------|--------------------|-------------|
| Conifers | 63.2 | 27.3 |
| Hardwoods | 36.4 | 72.7 |