

GREENHOUSE GAS OFFSET PROTOCOL FOR FOREST FUEL TREATMENTS

Bruce Springsteen Placer County Air Pollution Control District

Biomass Working Group March 18, 2020







GREENHOUSE GAS BENEFITS OF FUELS TREATMENTS

Fire resilient, large diameter trees





Mitigated catastrophic wildfire, delayed regeneration












GREENHOUSE GAS BENEFITS OF FUELS TREATMENTS

Renewable energy



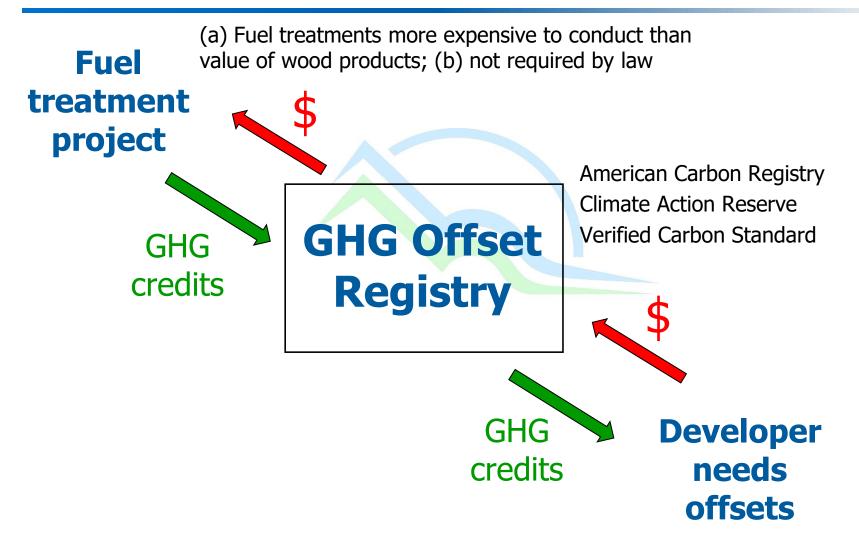








DRIVING A GREENHOUSE GAS OFFSET PROTOCOL






PROJECT FUNDING PARTNERS















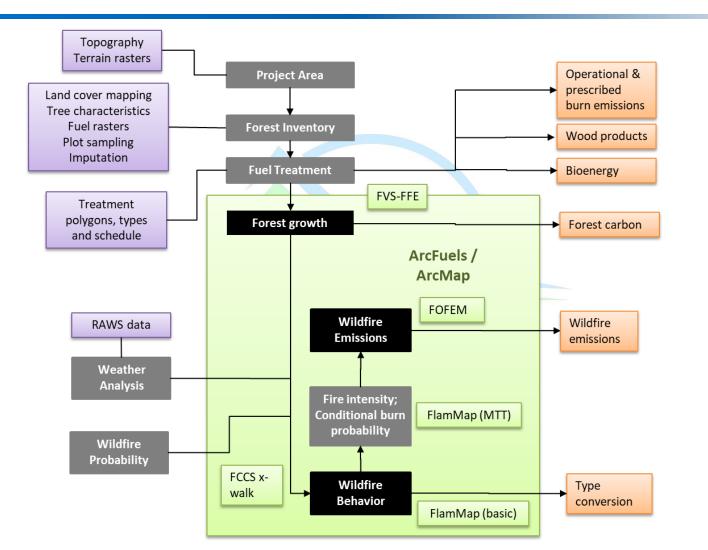
PROJECT CONTRACTORS







PROJECT PROTOCOL





- <u>Delayed reforestation</u>: For high severity burn areas, tree-dominated vegetation cover has not reestablished atleast 20 years post fire (burn area is grass- or shrub-land)
- Protocol recommends use of established delayed reforestation rates:
 - Determined high severity burn areas for fires prior to 1994 using USFS MTBS database (class 4 rated)
 - Identified burn areas that were forested prior to the fire (and veg type class) using CAL VEG 77
 - Determined if burn areas are forest or shrub 20 years post fire using Fveg 2015



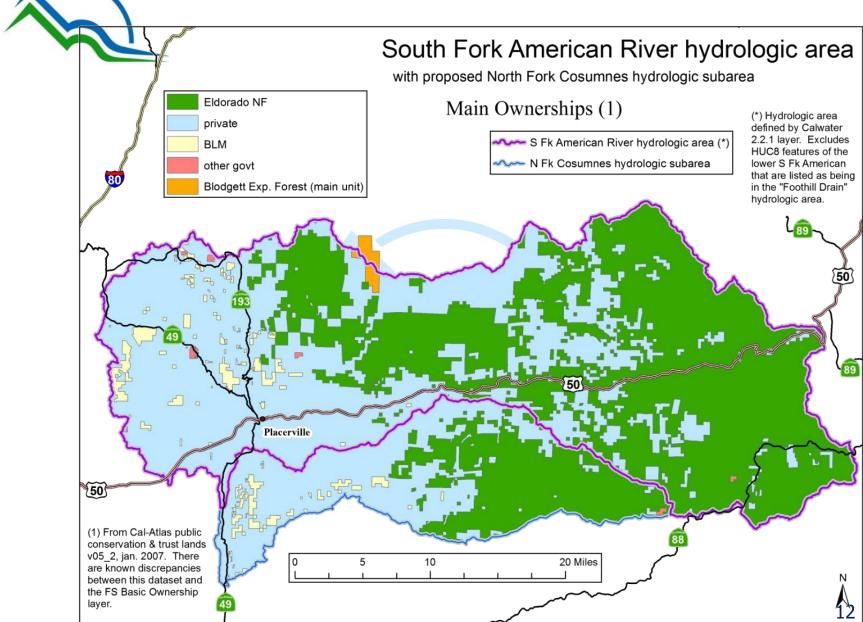
DELAYED REFORESTATION

Forest type (CALVEG77 WHRNAME)	Acres burnt at high severity	Delayed reforestation (% of acreage)
Sierran Mixed Conifer	40,706	43%
Chamise-Redshank Chaparral	25,404	87%
Montane Hardwood-Conifer	15,385	45%
Douglas-Fir	15,028	34%
Coastal Oak Woodland	14,559	61%
Montane Hardwood	14,073	44%
Jeffrey Pine	13,047	78%
Klamath Mixed Conifer	12,846	52%
Ponderosa Pine	11,579	50%
Mixed Chaparral	10,075	62%
Blue Oak Woodland	8,710	50%
Eastside Pine	8,475	9%
Red Fir	4,562	79%
Pinyon-Juniper	2,057	86%
Montane Chaparral	1,846	66%
White Fir	1,512	82%
Valley Oak Woodland	1,395	77%
Juniper	648	94%
Lodgepole Pine	124	21%
Subalpine Conifer	55	5%
Redwood	43	18%
Grand Total	202,127	55%



- CAL FIRE modeling uses old data before 2004
- Contemporary updated assessment using Moritz procedure:
 - Relative fire probability from Parisian (2012)
 - Absolute fire probability from fire perimeter data from the Monitoring Trends in Burn Severity database (1996-2015)
- 300 m resolution, forest types in 44 ecological supersections

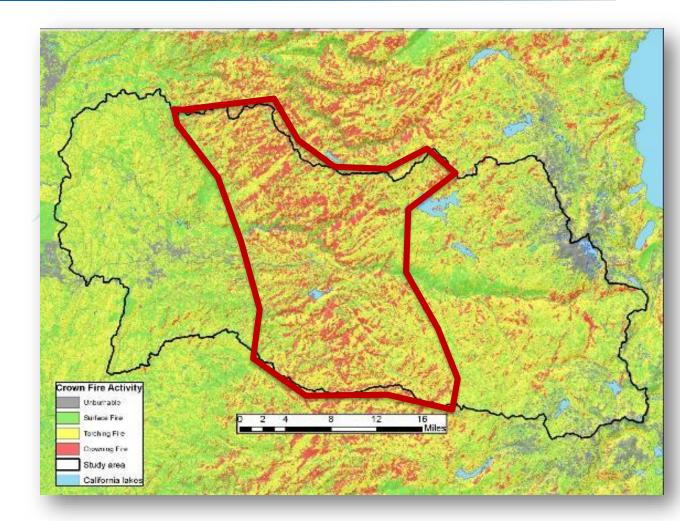
PROJECT CASE STUDY





Treatment:

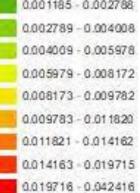
- Stand Density Index of 200
- 20% baseline, +20% project
- Prescribed burn



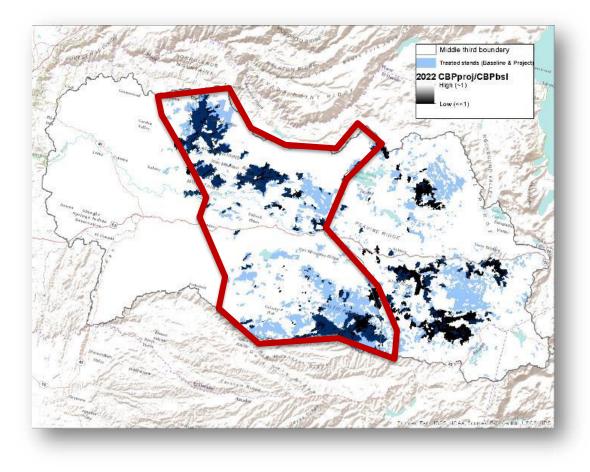


0.000000 - 0.001184 0.001185 - 0.002788

Probability

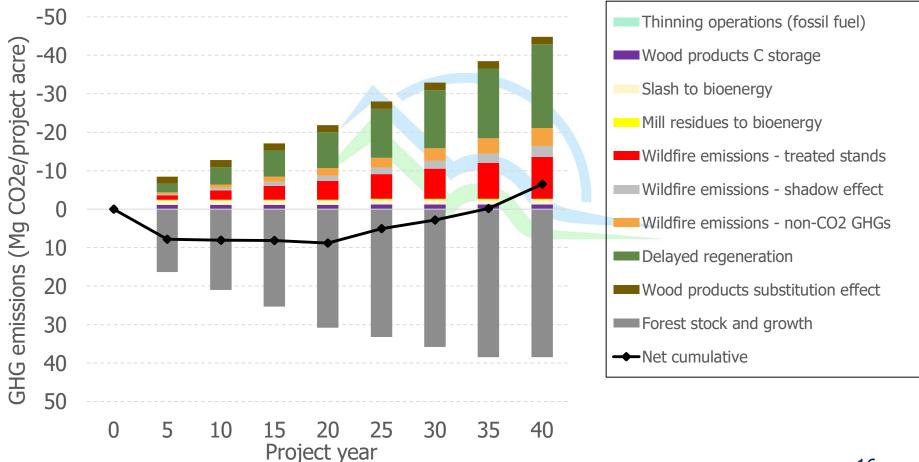








PROJECT CASE STUDY RESULTS





PROTOCOL ADOPTION STATUS

- Submitted to American Carbon Registry for adoption in Oct. 2018
- Rejected in Sept. 2019
 - Issue GHG credits before achieved
 - Temporary increase in GHG
 - High risk due to large treatment projects
 - Complex and probabilistic models
- Currently working with Climate Action Reserve for approval in their Climate Forward Registry
- Publish paper in peer-reviewed technical journal